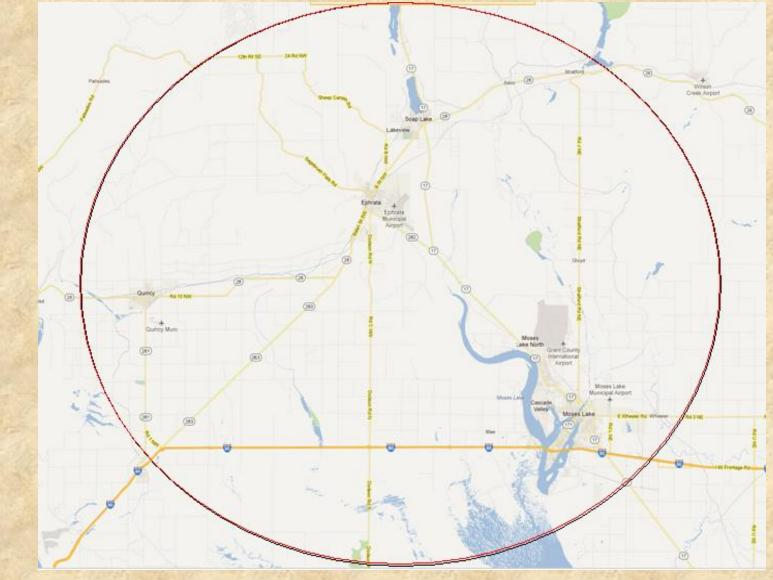



Area of Interest



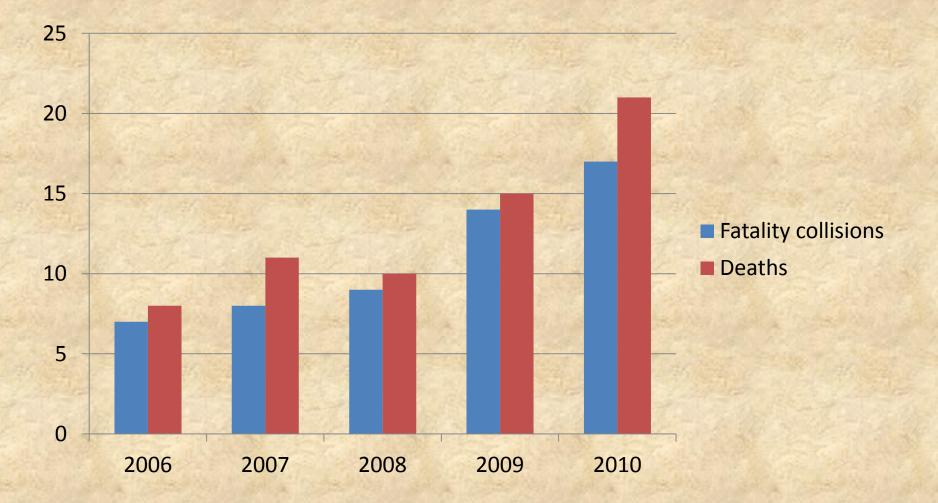
SCANNING



There was a significant increase in fatality and serious injury collisions in the "Basin Triangle" from 2006 thru 2010.

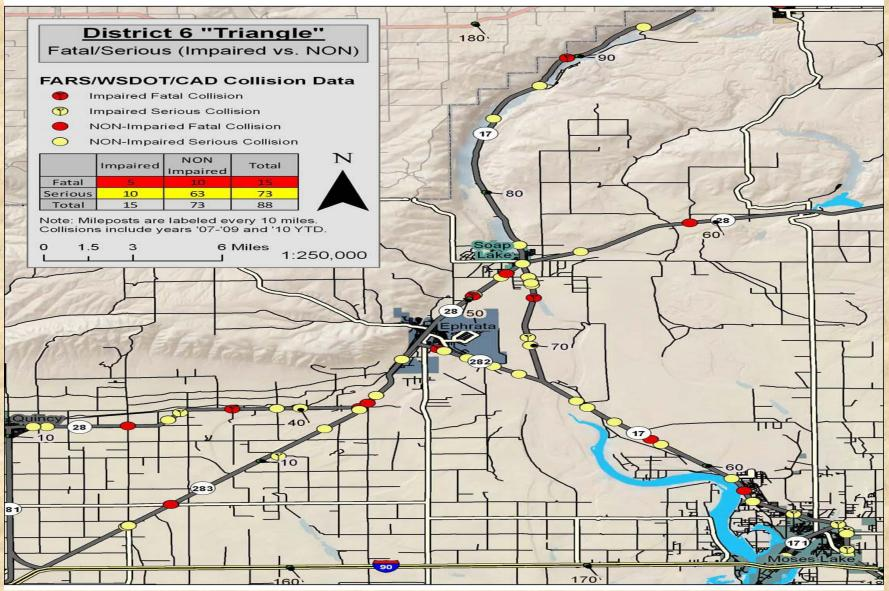
- A high number of collisions occurred between Moses
 Lake, Ephrata and the Soap
 Lake area involving teenage drivers.
- The majority of "erratically driven vehicle" complaints were also from this area.

Fatality Collisions and Deaths Basin APA 2006-2010





2007-2010 Fatal/Serious (Impaired vs. NON-Impaired)

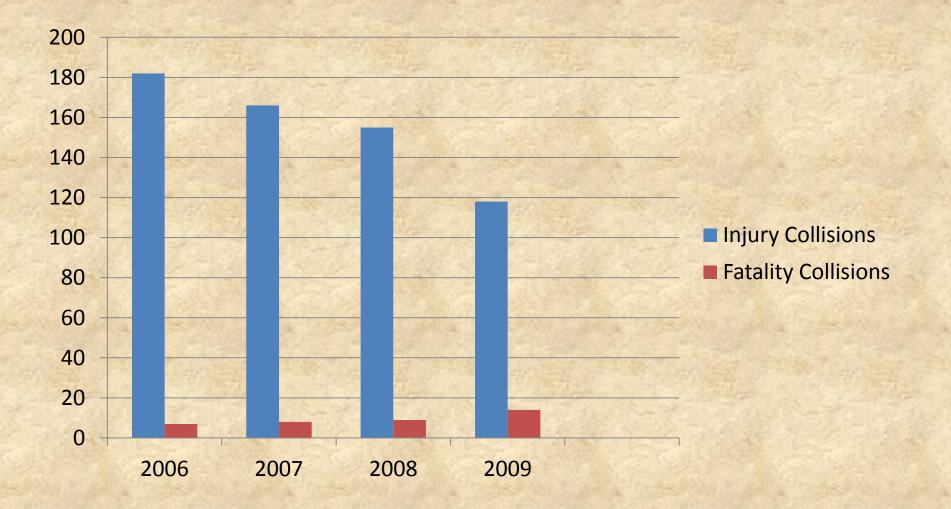


ANALYSIS


- The increase in injury and fatality collisions is not new to the Basin APA and has been addressed by two previous POPS projects, which were successful.
 - Traffic Safety Corridor Project on SR 17 between Moses Lake and Othello. (2001)
 - The State Route 243 Project on SR 243 between Vantage and Vernita. (2005)
- There has never been a POPS project for the "Basin Triangle".



Statistical Baseline



Stakeholders



RESPONSE

 Goal – To reduce the increasing trend of injury and fatality collisions in the Basin APA by at least 4% by December 31, 2011.

Action Plan

Enforcement
Engineering
Education

Enforcement Central Basin Traffic Safety Task Force (CBTSTF)

 Meet with surrounding Law Enforcement agencies and organize dates for emphasis patrols





Moses Lake Police Department



Grant County Sheriff's Office



Ephrata Police Department



Quincy Police department





Washington State Patrol





WSP Proactive Enforcement

	2010	2011	Difference
TOTAL VIOLATOR CONTACTS	19,409	24,374	+ 20%
DUI ARRESTS	344	355	+ 3%
SPEED VIOLATORS	13,168	16,891	+ 22%
SEAT BELT VIOLATORS	1,347	1,848	+ 27%
DRUG ARRESTS	99	174	+ 43%
AGGRESSIVE DRIVERS	1,975	2,005	+ 1%
COLLISIONS INVESTIGATED	633	511	- 19%

Engineering Grant County Road District

Engineering SR 283 and Road 5 NW

Engineering

Washington State Department of Transportation



Engineering SR 281 Spur and SR 281



Engineering SR 281 Spur and SR 281



Engineering NB SR 17 and SR 28



Engineering NB SR 17 and SR 28




Central Basin Traffic Safety Task Force

Education

Public Safety Announcement

- FM KDRM
- AM KBSN
- Six times a day seven days a week
- Performed by local law enforcement



Teen Education

- 26 presentations/15 schools
- Approximately 5,890 attendees
- Meetings with School Administrators
- Meetings with supervisors, task force coordinator, and others to complete our project
- Visual aids/crash cars

Education

High School Presentation

Drug Categories

CNS Depressants Prozac, Soma, Ambien, Xanax, & Diazepam

CNS Stimulants Methamphetamine, Cocaine, & Adderall

Hallucinogen LSD, Psilocybin Mushrooms, & Ecstasy

Dissociative Anesthetic PCP & Ketamine

Educational Vehicles





CPASA Event Big Bend Community College



Education

Moses Lake Moonlight Parade



Education Grant Co. Fair



Education \$7,200 State Farm Grant



Seven Thousand Two Hundred

From: State Farm Insurance Companies For: Safe Teen Driving Emphasis Project

"000000000" 0 00 000000" 00 00

Non-Negotia

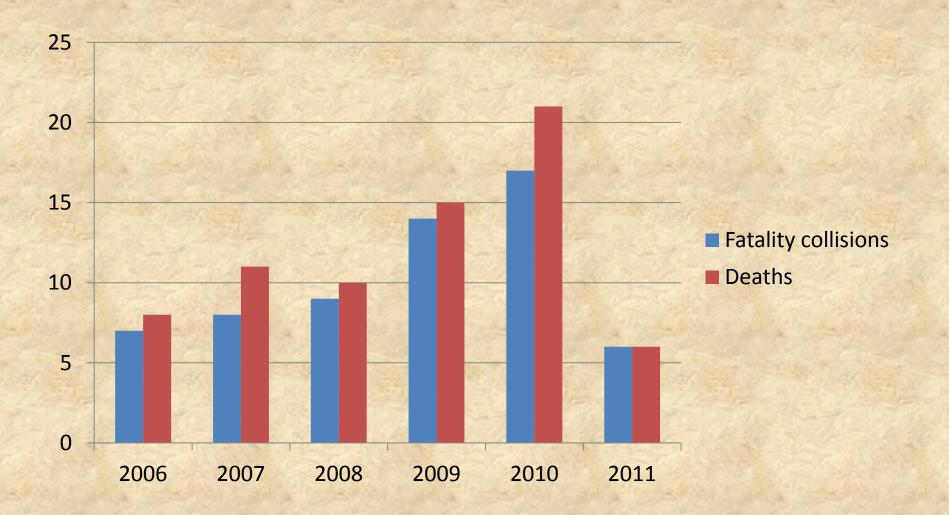
09/05/2011 11:13

Challenges

- Funding
 - Traffic Safety Overtime Funds
 - Local Overtime Funds

- Tourists
 - Education
 - Unfamiliar with Local Roadways

ASSESSMENT



ASSESSMENT

2011 vs 2010

<u>2011 vs 5 YR AVERAGE</u> (2006-2010)

- 64.7% DECREASE OF FATAL COLLISIONS
- 36.8% DECREASE OF FATAL
 COLLISIONS

- 12.8% DECREASE INJURY
 COLLISIONS
- 7% DECREASE OF INJURY
 COLLISIONS



